Solar Walk

Looking towards Robert Fulton Drive



Existing Condition (44' Existing Total Width)



Option 2A: Solar Walk: (49' Proposed Total Width)

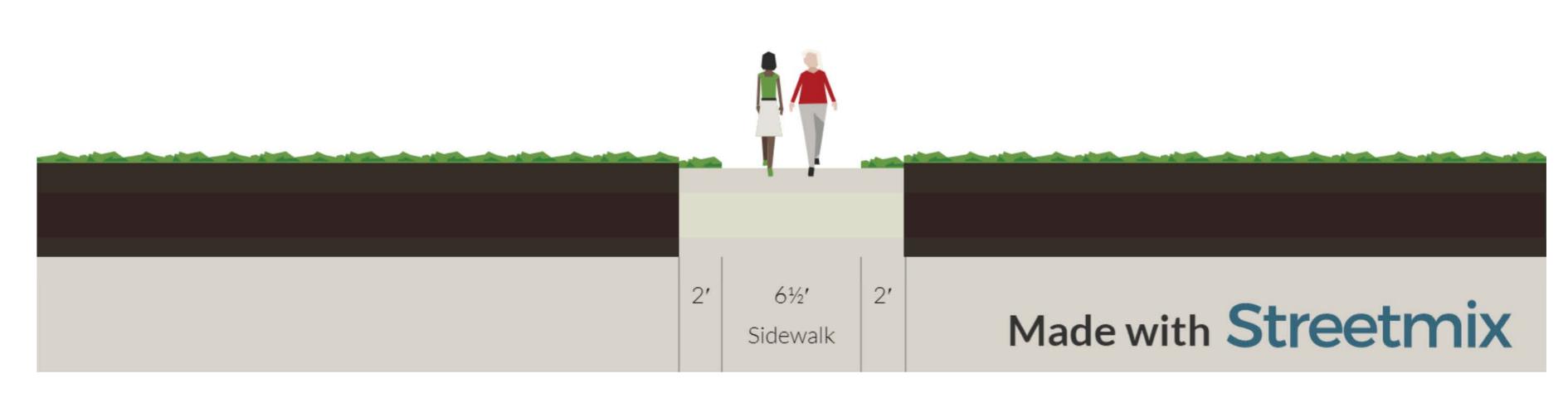
Existing sidewalk remains (east side), convert existing sidewalk to shared-use path (west side)



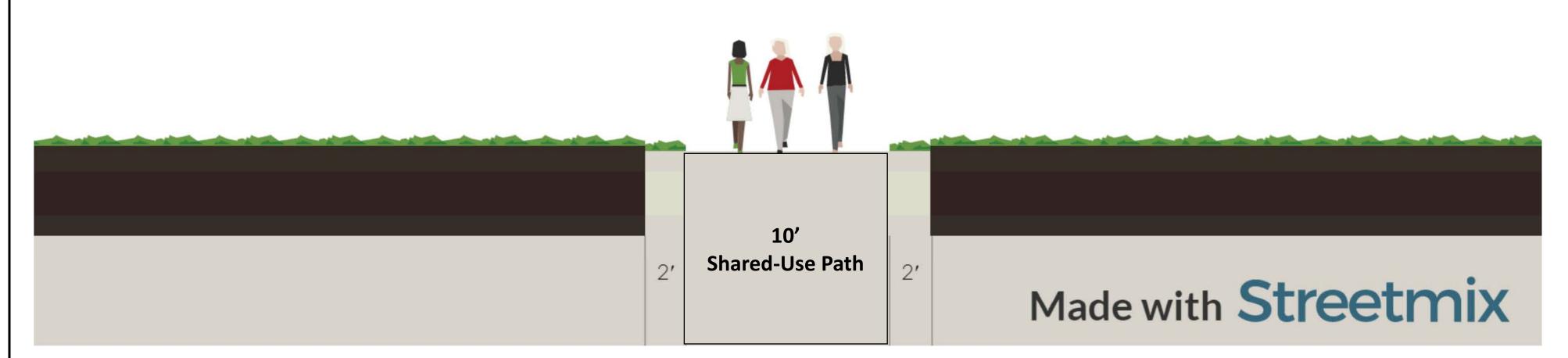
Example: Shared-Use Path (Columbia, MD)



Columbia Association Pathway




Existing Condition (10.5' Total Width [Varies])



Option 2A: Columbia Association Pathway (12' - 14' Proposed Total Width)*

Convert existing path to shared-use path



Example: Shared-Use Path (Columbia, MD)

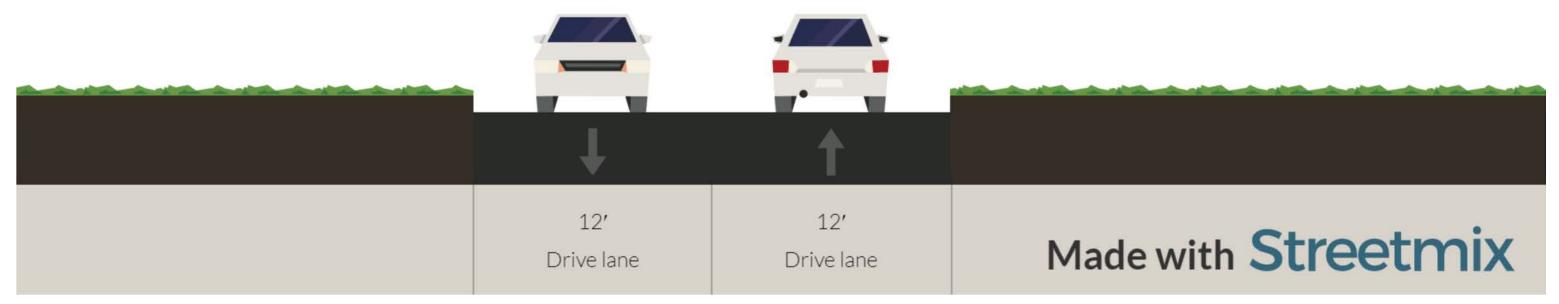
*Note: Path width varies between 8' - 10' for this option to minimize impacts to existing natural resources.



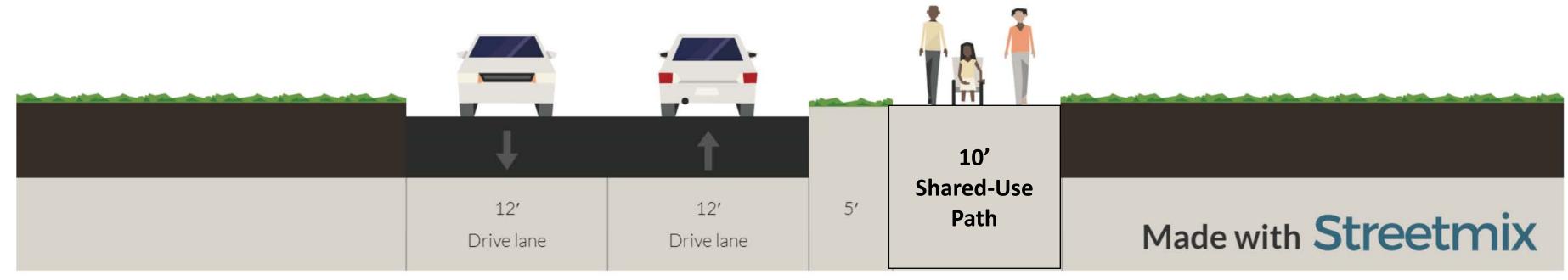


Gentle Shade and Gracious End Court

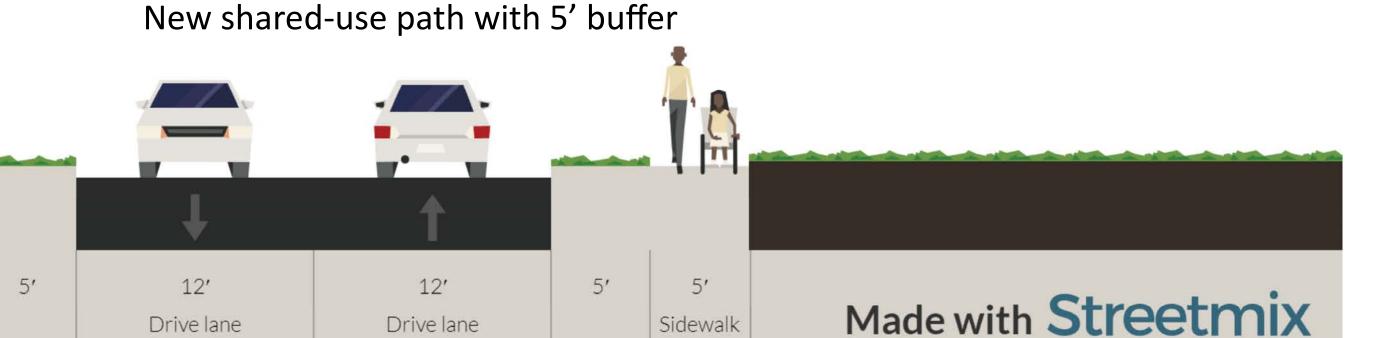
Looking towards Oakland Mills Road



Existing Condition—Gentle Shade (24' Existing Total Width)



Option 2A: Gentle Shade (39' Proposed Total Width)



Sidewalk

Existing Condition—Gracious End Court (44' Existing Total Width)


Drive lane

Drive lane



Option 2A: Gracious End Court (49' Proposed Total Width)

Existing sidewalk remains (south side), convert existing sidewalk to shared-use path (north side)



Example: Shared-Use Path (Columbia, MD)

Sidewalk



Oakland Mills Road

Looking towards Snowden River Parkway




Existing Condition (55' Existing Total Width)



Option 2A: Oakland Mills Road (68' Proposed Total Width)

New shared-use path with 5' buffer



Example: Shared-Use Path (Columbia, MD)



Snowden River Parkway - South of Robert Fulton Drive Looking towards Robert Fulton Drive

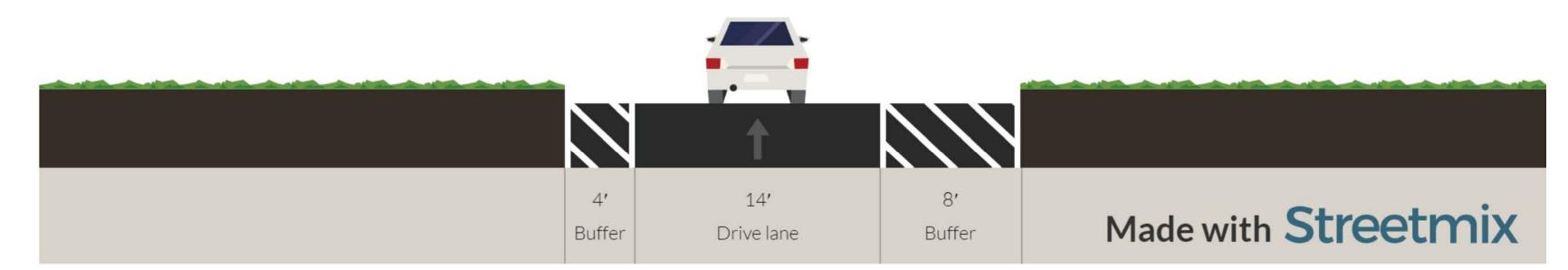


Existing Condition—Snowden River Parkway (96' Existing Total Width)

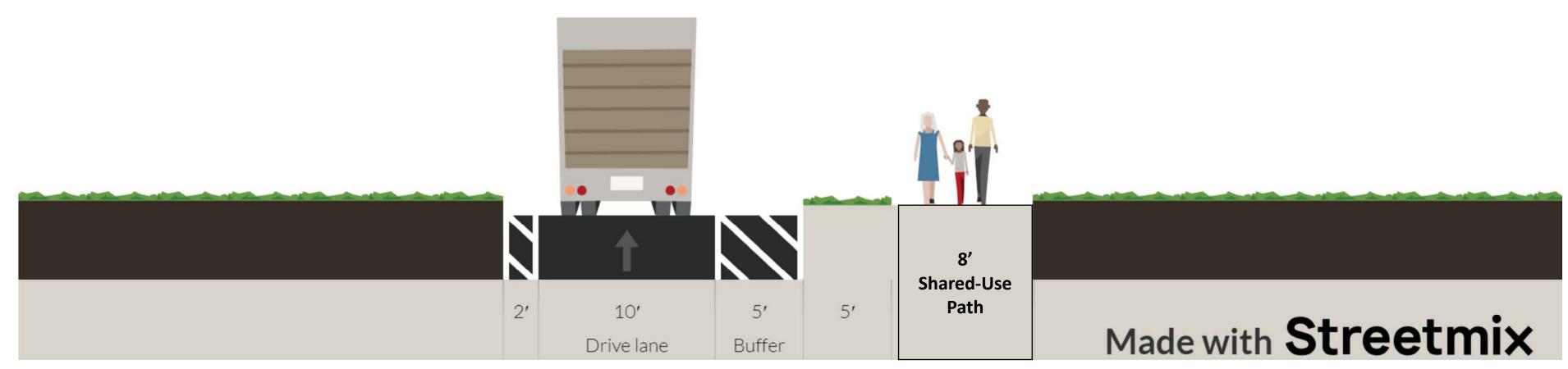


Option 2B: South Side of Roadway (109' Proposed Total Width)

New shared-use path with 5' buffer




Existing Condition—Snowden River Parkway Ramp to Robert Fulton Drive (26' Existing Total Width)



Option 2B: Snowden River Parkway Ramp to Robert Fulton Drive (30' Proposed Total Width)

New shared-use path with 5' buffer



Example: Shared-Use Path (Columbia, MD)

